



# Monitoring sustainable development: Why location matters in Australia



Greg Scott
Director, National Geographic Information
Geoscience Australia

### Monitoring sustainable development: Why location matters in Australia



**National Water Information Strategy** 

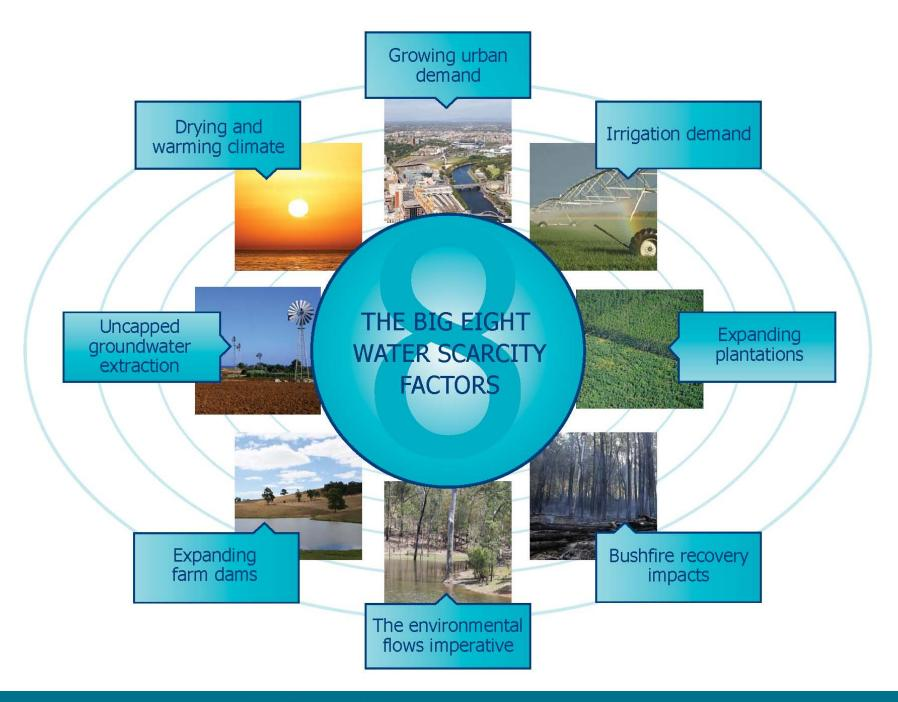


Understanding Energy and Water Resources



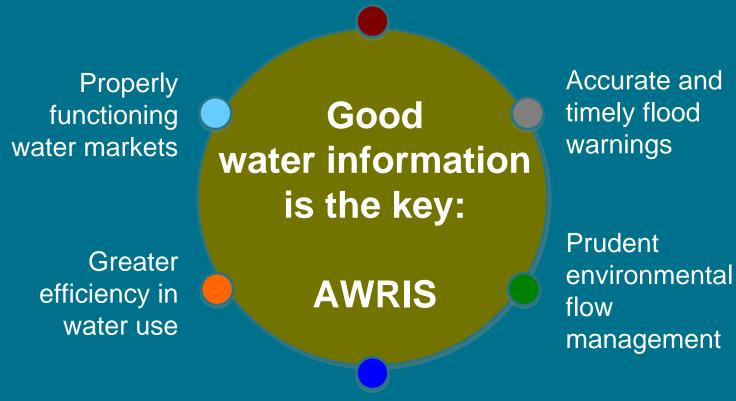
Disaster Risk Reduction in the Region

Geospatial information has a vital role to play in measuring, mapping, and monitoring these critical issues for policy making, evidence based decision making, and sustainable development



#### Information to support water reform

Judicious infrastructure investments

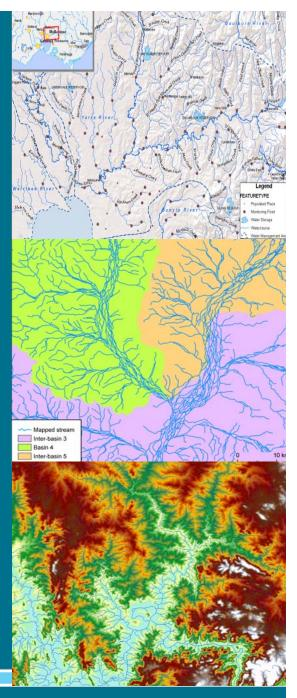


Fair pricing and equitable sharing of a scarce resource



## Understanding Australia's water resources

- The Australian Water Resources Information System (AWRIS) delivers high quality water information, essential to managing Australia's water resources
- The "Geofabric" registers the spatial relationships between important hydrologic features such as rivers, dams, lakes, aquifers, and monitoring points
- By detailing the location dimensions and connectivity of these hydro-features, we are able to see how water is stored, transported and used through the landscape
- The Geofabric will become the geospatial information framework for Australia's sustainable water information activities

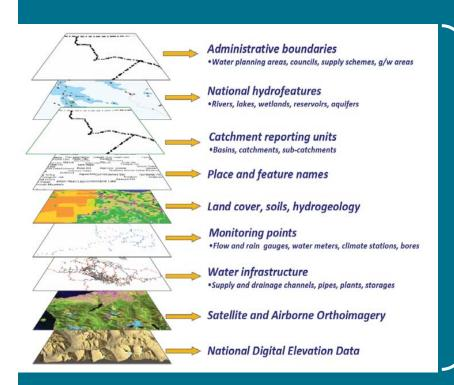


### Water information

Data ~ Information ~ Insight

### Geospatial information and relationships

### Management of water resources in the national interest





Groundwater and surface water modelling and reporting

Policy development

Evidence based decision making

Service delivery

Engaging the community

### Monitoring sustainable development: Why location matters in Australia



**National Water Information Strategy** 



Understanding Energy and Water Resources



Disaster Risk Reduction in the Region

Geospatial information has a vital role to play in measuring, mapping, and monitoring these critical issues for policy making, evidence based decision making, and sustainable development

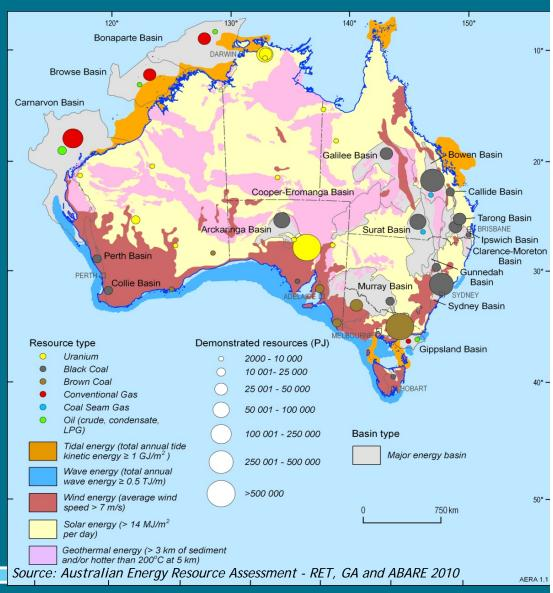
#### **Energy in Australia**

### Abundant and diverse energy resources:

- Coal (black and brown) underpins exports and low-cost domestic electricity production
- Uranium >30% of world resources
- Conventional and coal seam gas
  - can meet domestic and export demand to 2030 and beyond
- Oil (crude, condensate, LPG) more limited
  - Australia reliant on imports for transport fuels

## Renewable energy resources: hydro, geothermal, wind, solar, wave, tide, bioenergy

- Hydro largely developed
- Wind power growing rapidly
- Others largely undeveloped due to immature technology. Greater contribution by 2030



#### **Groundwater in Australia**

#### Groundwater usage:

- 17% of available water
- 30% of high security water in drought
- Only source of water for many regional towns, mining and remote indigenous communities

70% of rivers are dependent on baseflow

Groundwater is critical for groundwater dependent ecosystems – but poorly understood

Groundwater is also a critical issue in national energy security (coal seam gas, uranium, geothermal, shale gas)







### Understanding Australia's energy and water resources

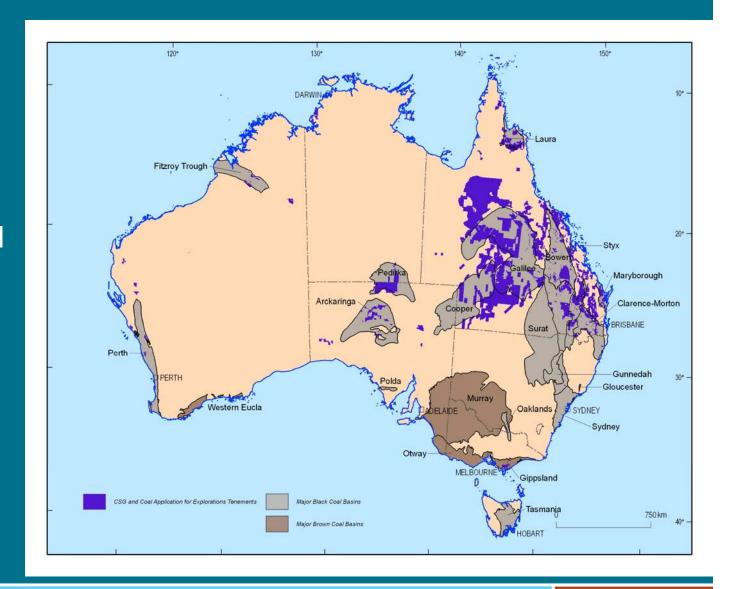
- Increasing development of alternative energy sources – coal seam gas, geothermal, shale gas
- Impacts on groundwater unknown and unable to be quantified, particularly across large aquifers
- New focus on scientific evidence to build confidence in coal seam gas and coal mining
- To better inform environmental regulation and impacts of coal seam gas and coal developments on groundwater across Australia
- Early results expected



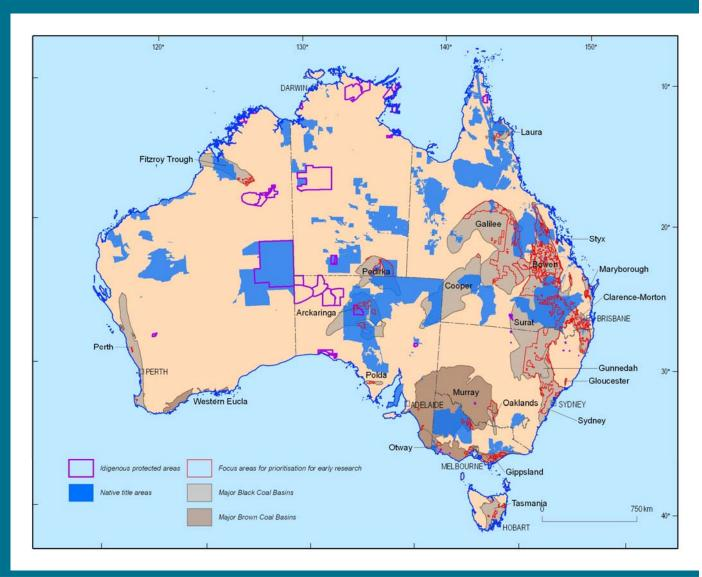




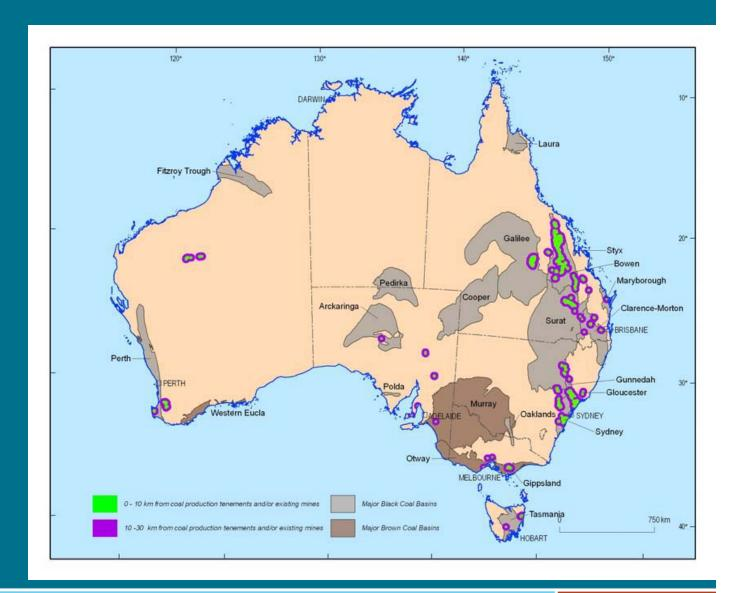
CSG and coal resource extraction applications across major coal areas



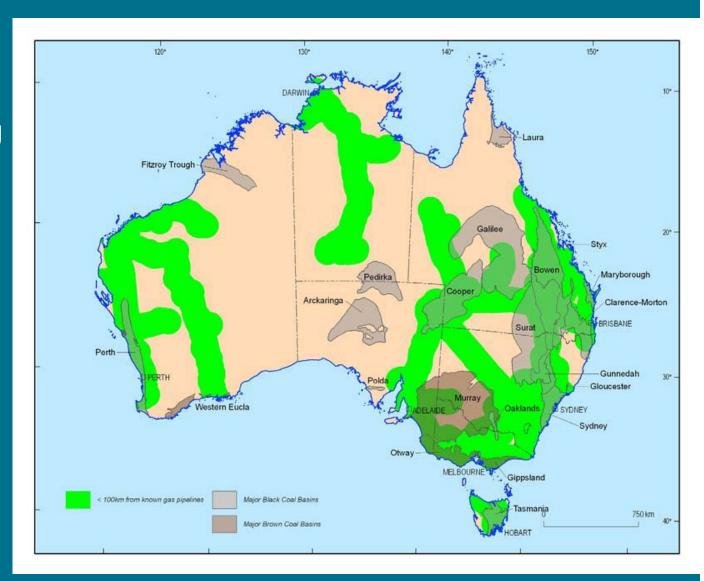
Areas of cultural and environmental significance assist in prioritising ecological and social factors



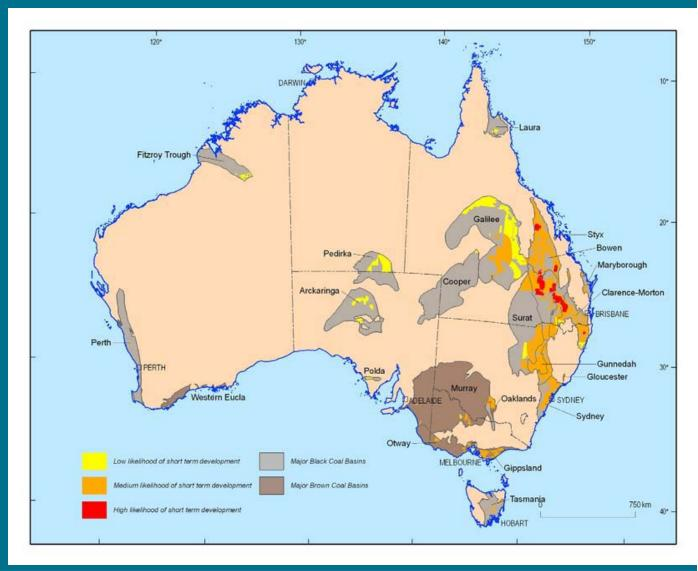
Existing mines and associated infrastructure are identified



By identifying the location of existing gas infrastructure the indicative areas of new developments can be identified

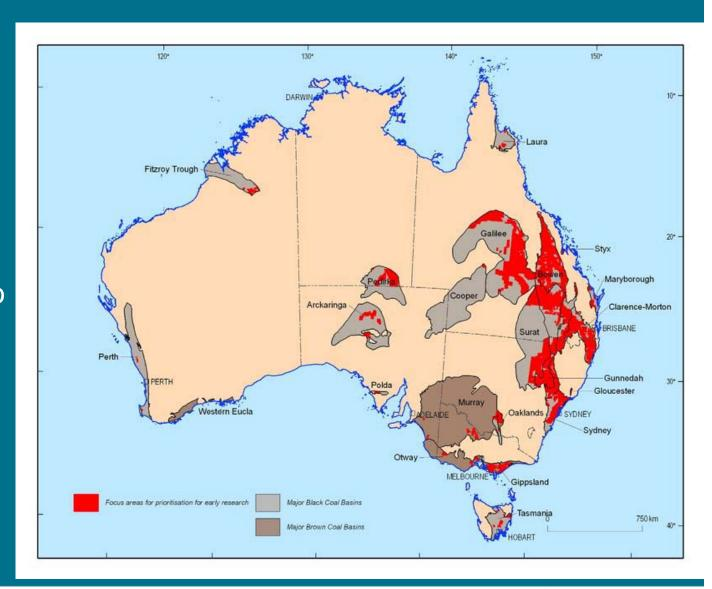


By combining the previous datasets we can identify the areas and likelihood of potential short-term development



These are the initial focus areas to build the scientific evidence.

The next step is to understand the groundwater resources interacting with these areas



### Monitoring sustainable development: Why location matters in Australia



**National Water Information Strategy** 

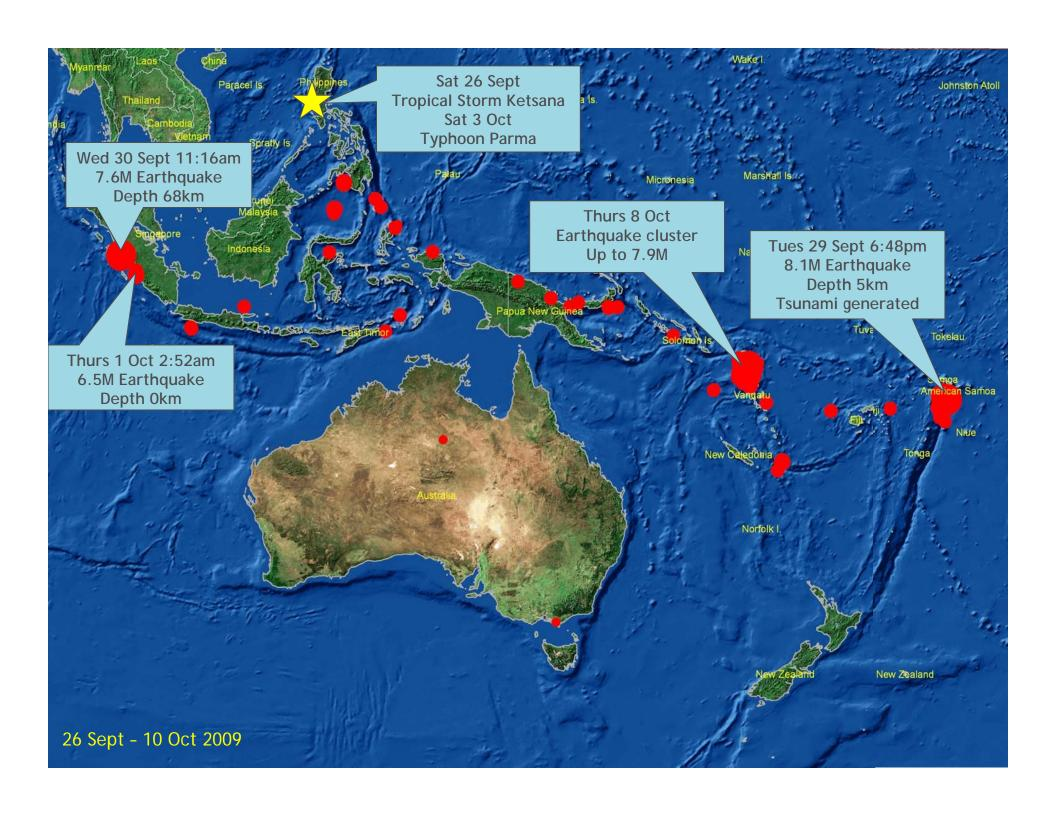


Understanding Energy and Water Resources



Disaster Risk Reduction in the Region

Geospatial information has a vital role to play in measuring, mapping, and monitoring these critical issues for policy making, evidence based decision making, and sustainable development



#### TS Ketsana, Manila

- Descended on the greater Manila area on 26 Sept. 2009
- Not strong in terms of wind intensity, but 420mm of rain in 24hrs
- 464 deaths and total damage PhP4 billion
- Flood depths up to 6 metres, taking months to recede
- Uncontrolled urbanisation poor planning, insufficient floodways, drainage clogged, infrastructure and settlements encroaching on natural waterways, informal settlers on riverbanks and hazard areas
- No coordination: key datasets, tools and information required
- Required a comprehensive program of hazard and risk assessment to improve knowledge





## Greater Metro Manila area risk assessment project (2010-2013)


Initiated by Australian Government in response to TS *Ketsana* in 2009, and part of a broader AusAID disaster resilience initiative

Objective is to assess the potential impact from flood, cyclone and earthquake in the Greater Metro Manila area by developing and providing fundamental geospatial datasets, information, and capacity

Data includes high resolution Digital Elevation Models, imagery, and exposure information to underpin disaster impact scenario modelling




#### High resolution Digital Elevation Model and imagery





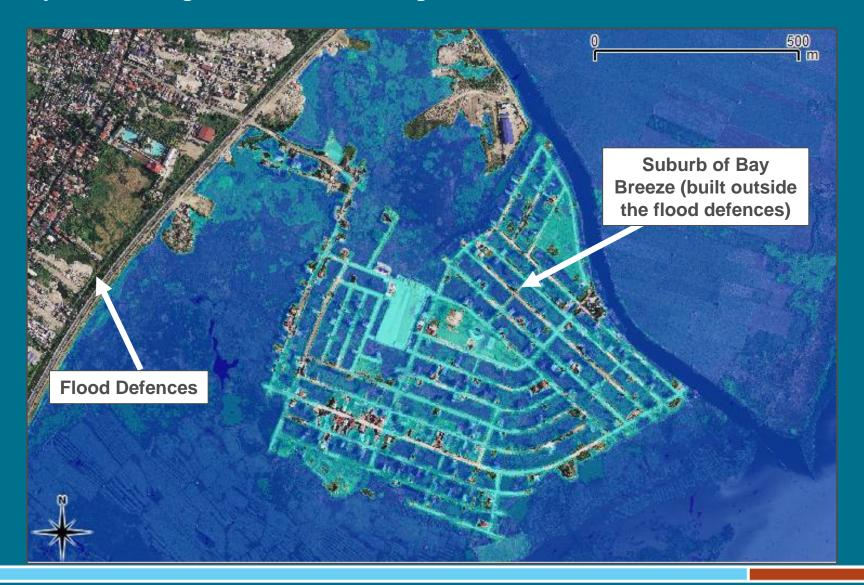
#### High resolution Digital Elevation Model and imagery



High-resolution imagery draped over Digital Elevation Model

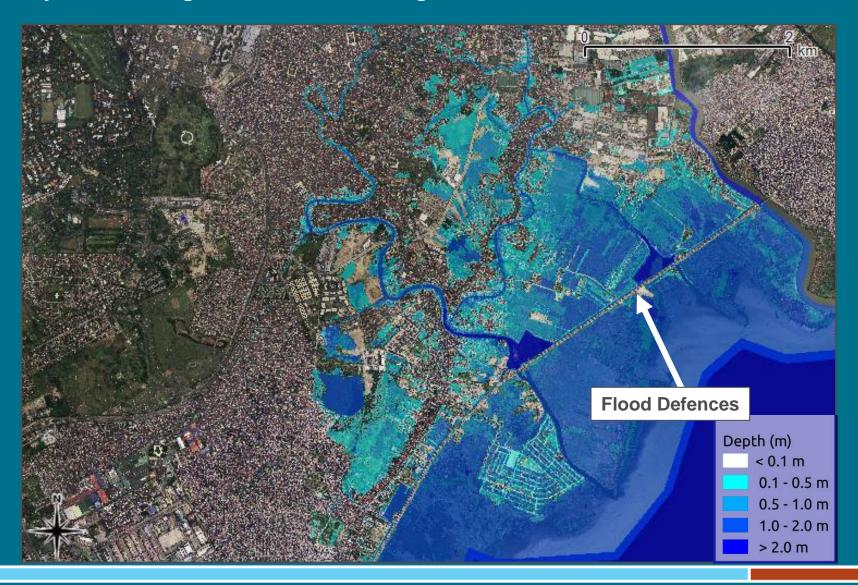
#### Taguig flood modelling

1 in 5 year Lake Laguna flood – assuming flood defences work



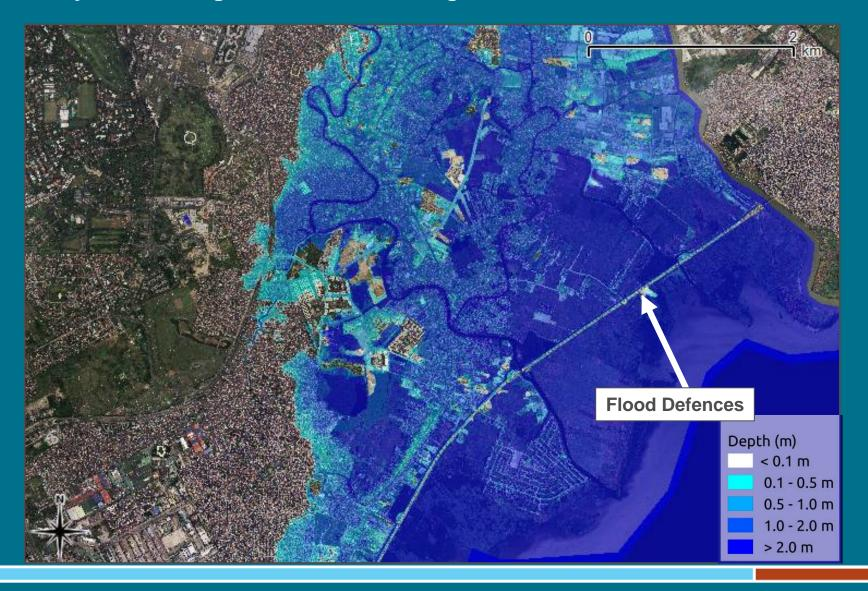
#### **Taguig flood Modelling**

1 in 5 year Lake Laguna flood – assuming flood defences fail



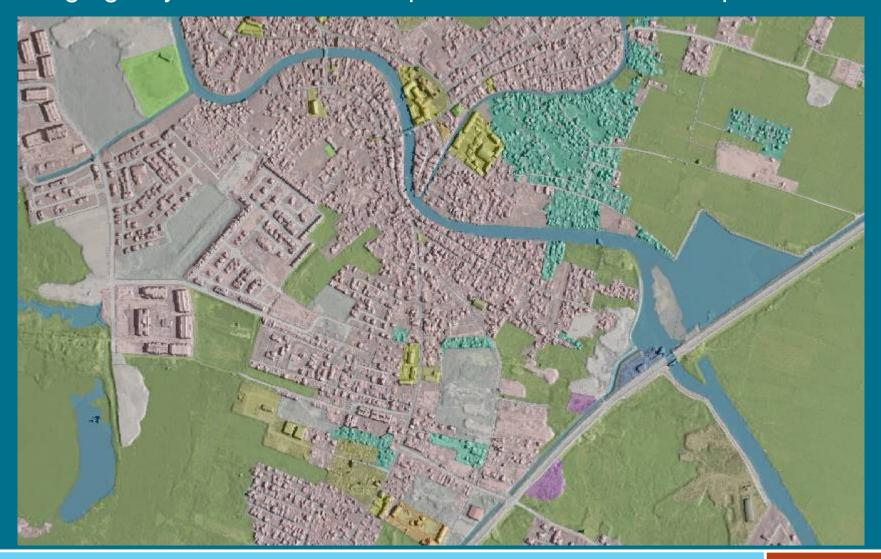
#### Taguig flood modelling

1 in 100 year Lake Laguna flood – assuming flood defences fail



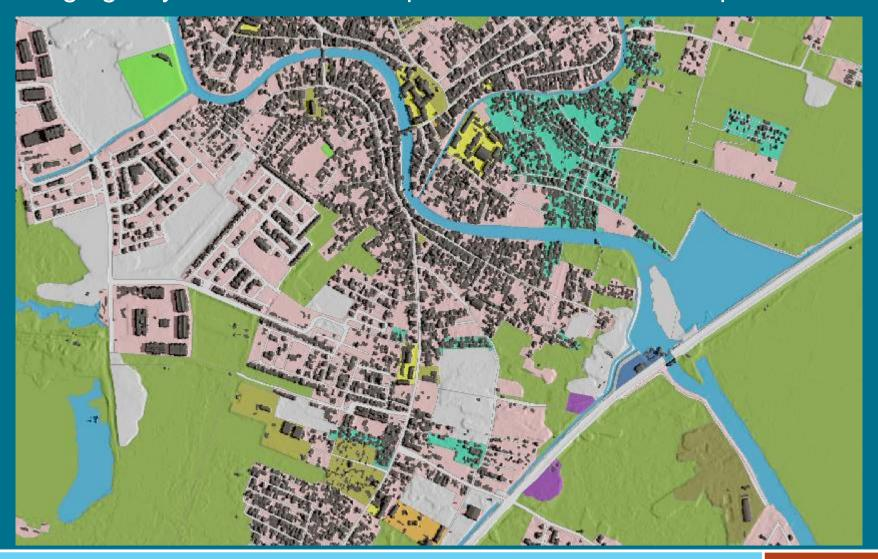
#### **Exposure Information**

Taguig City – first LGU for exposure database development



#### **Exposure Information**

Taguig City – first LGU for exposure database development



"How can you manage that which you cannot measure? This (data) can be used for measuring. How can you monitor effectively that which you cannot map?"

Presidential Advisor on Environmental Protection, Mr. Nereus Acosta, Government of Philippines, September 2011





# Monitoring sustainable development: Why location matters in Australia



Greg Scott
Director, National Geographic Information
Geoscience Australia